. Charles Morris, Chair Town of Linden

Diane Wheatley, Vice-Chair Cumberland County

Jami McLaughlin, Town of Spring Lake Harvey Cain, Jr., Town of Stedman

Donovan McLaurin Wade, Falcon & Godwin



COUNTY of CUMBERLAND

Planning & Inspections Department

September 5, 2017

MEMORANDUM

- TO: Cumberland County Joint Planning Board Cumberland County Board of Education Embarq Fayetteville Public Works Commission
- **FROM:** Jeff Barnhill, Planner I Land Use Codes Section
- SUBJECT: Monthly Report for August 2017 Subdivision & Site Development Plans

The following list of projects is submitted for your information. Please find attached a copy of the respective vicinity maps indicated by the case number and project name.

- CASE NO: 14-066

 NAME OF DEVELOPMENT: Cumberland County Solid Waste Management TYPE OF REVIEW: Subdivision Review
 LOCATION: 3753 Dudley Road
 ZONING: RR Rural Residential District
 NUMBER OF LOTS: 1
 TOTAL ACREAGE: 19.7 +/ JURISDICTION: Cumberland County
 STAFF APPROVAL DATE: August 2, 2017
 OWNER/DEVELOPER: Cumberland County
- 2. CASE NO: 17-011 NAME OF DEVELOPMENT: Sanchez Property TYPE OF REVIEW: R15 Site Plan Review LOCATION: 6345 Clinton Road ZONING: R15 Residential District NUMBER OF UNITS: 1 TOTAL ACREAGE: 33.12 +/-JURISDICTION: Stedman STAFF APPROVAL DATE: February 10, 2017 STEDMAN COMMISSIONERS APPROVAL DATE: August 3, 2017 OWNER/DEVELOPER: Juan Sanchez

Thomas J. Lloyd, Director

Cecil P. Combs, Deputy Director

Vikki Andrews, Carl Manning, Lori Epler, Cumberland County

Benny Pearce, Town of Eastover

Patricia Hall, Town of Hope Mills 3. CASE NO: 17-091

NAME OF DEVELOPMENT: River Woods Reserve TYPE OF REVIEW: Subdivision Review LOCATION: East side of SR 2337 (Wilmington Road), north of I-95 ZONING: A1Agricultural & CD Conservancy Districts NUMBER OF LOTS: 6 TOTAL ACREAGE: 31.92 +/-JURISDICTION: Cumberland County STAFF APPROVAL DATE: August 2, 2017 OWNER/DEVELOPER: Hasty Surveying

- 4. CASE NO: 17-095 NAME OF DEVELOPMENT: Grays Creek Vol. Fire Department TYPE OF REVIEW: Subdivision Review LOCATION: East side of SR 1155 (Fire Department Road) ZONING: A1Agricultural District NUMBER OF LOTS: 1 TOTAL ACREAGE: 20.23 +/-JURISDICTION: Cumberland County STAFF APPROVAL DATE: August 7, 2017 OWNER/DEVELOPER: Kevin Herndon
- 5. CASE NO: 17-098

NAME OF DEVELOPMENT: Randy Venters Property TYPE OF REVIEW: Subdivision Review LOCATION: 2989 Lake Upchurch Drive ZONING: RR Rural Residential District NUMBER OF LOTS: 2 TOTAL ACREAGE: 13.15 +/-JURISDICTION: Cumberland County STAFF APPROVAL DATE: August 11, 2017 OWNER/DEVELOPER: Randy Venters

6. CASE NO: 17-097

NAME OF DEVELOPMENT: Mitchell & Tony Ackerman Property TYPE OF REVIEW: Subdivision Review LOCATION: 12041 Ludhorne Road ZONING: A1 Agricultural District NUMBER OF LOTS: 2 TOTAL ACREAGE: 78.35 +/-JURISDICTION: Cumberland County STAFF APPROVAL DATE: August 14, 2017 OWNER/DEVELOPER: Tony Ackerman 7. CASE NO: 17-101

NAME OF DEVELOPMENT: Sandy Grove Baptist Church TYPE OF REVIEW: A1Site Plan Review
LOCATION: 4568 Wade-Stedman Road
ZONING: A1 Agricultural District
NUMBER OF UNITS: 1
TOTAL ACREAGE: 4.28 +/JURISDICTION: Cumberland County
STAFF APPROVAL DATE: August 14, 2017
OWNER/DEVELOPER: Sandy Grove Baptist Church

 CASE NO: 17-100 NAME OF DEVELOPMENT: Megan Ball Property TYPE OF REVIEW: Group Development Review LOCATION: 6638 Lina Drive ZONING: R40A Residential District NUMBER OF UNITS: 2 TOTAL ACREAGE: 2.08 +/-JURISDICTION: Cumberland County STAFF APPROVAL DATE: August 15, 2017 OWNER/DEVELOPER: Laura Harrison

9. CASE NO: 17-099

NAME OF DEVELOPMENT: Duke Energy Progress Substation Expansion TYPE OF REVIEW: R10 Site Plan Review LOCATION: 5890 Hunting Ridge Road ZONING: R10 Residential District NUMBER OF UNITS: 1 TOTAL ACREAGE: 10.22 +/-JURISDICTION: Cumberland County STAFF APPROVAL DATE: August 15, 2017 OWNER/DEVELOPER: Duke Energy Progress

10. CASE NO: 17-094

NAME OF DEVELOPMENT: Harvest Baptist Church TYPE OF REVIEW: R6 Site Plan Review LOCATION: 5504 McPhail Street ZONING: R6 Residential District NUMBER OF UNITS: 1 TOTAL ACREAGE: 2.96 +/-JURISDICTION: Hope Mills STAFF APPROVAL DATE: August 11, 2017 HOPE MILLS COMMISSIONERS' APPROVAL DATE: August 21, 2017 OWNER/DEVELOPER: Harvest Baptist Church 11. CASE NO: 17-096

NAME OF DEVELOPMENT: Menscer Motorsports TYPE OF REVIEW: C(P) Site Plan Review LOCATION: 120 Missy Byrd Drive ZONING: C(P) Planned Commercial District NUMBER OF UNITS: 1 TOTAL ACREAGE: 0.75 +/-JURISDICTION: Cumberland County STAFF APPROVAL DATE: August 22, 2017 OWNER/DEVELOPER: Southeastern Design & Construction

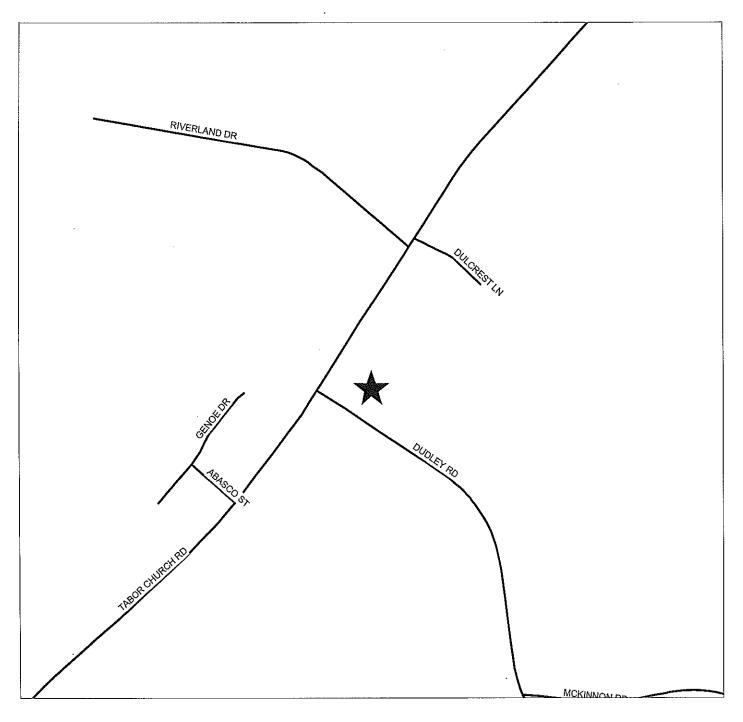
12 CASE NO: 17-104

NAME OF DEVELOPMENT: Davis Property TYPE OF REVIEW: Zero Lot Line Subdivision Review LOCATION: 3551 Blossom Road ZONING: A1 Agricultural District NUMBER OF LOTS: 2 TOTAL ACREAGE: 6.27 +/-JURISDICTION: Cumberland County STAFF APPROVAL DATE: August 30, 2017 OWNER/DEVELOPER: Richard Davis

CUMBERLAND COUNTY SOLID WASTE MANAGEMENT SUBDIVISION REVIEW CASE NO. 14-066

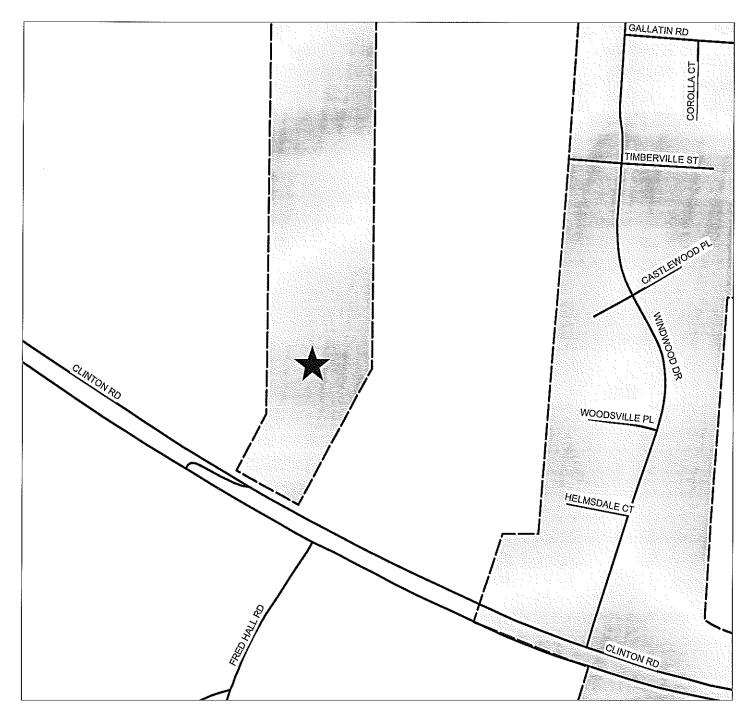
.

í



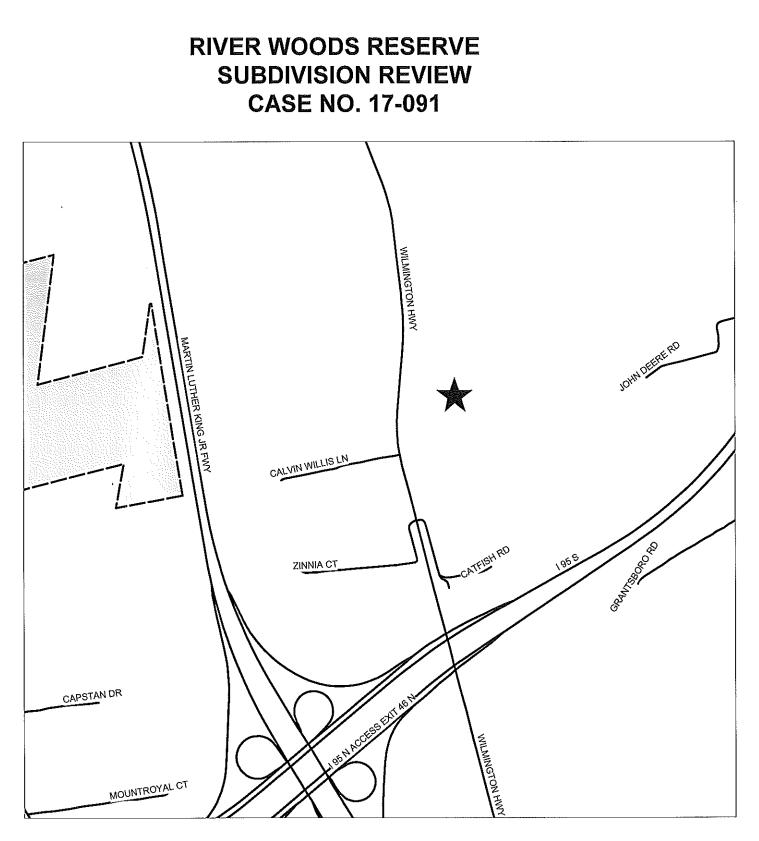
PIN(S): 0463-92-7667red by GJB - JPB MAY 19, 2014

JUAN R. SANCHEZ PROPERTY R15 SITE PLAN REVIEW CASE NO. 17-011



PIN(S): -0486-44-0007-Created by GJB - EMB January 25, 2017

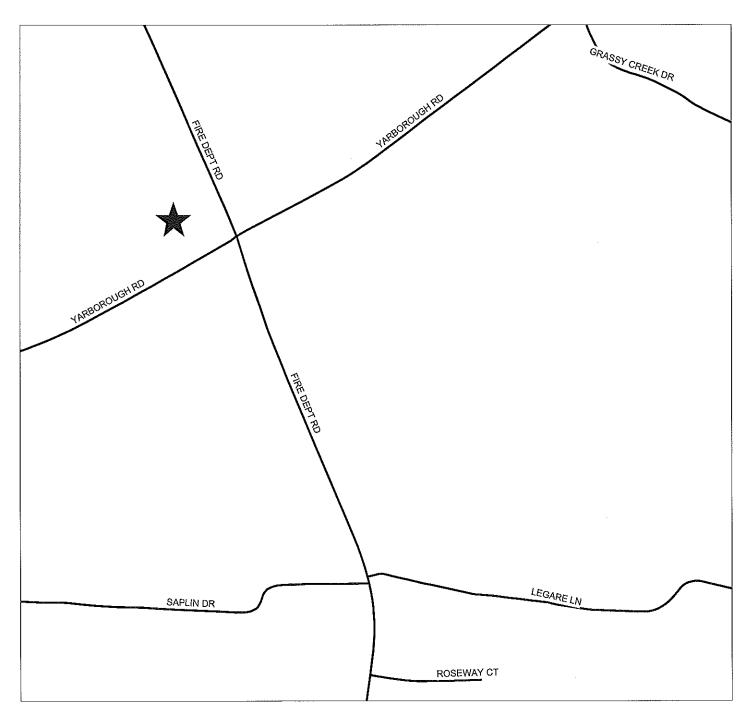
^N



PIN(S): 0445-41-4445- & 0445-40-4883- & 0445-40-4382-Created by GJB - EMB JULY 13, 2017

^N

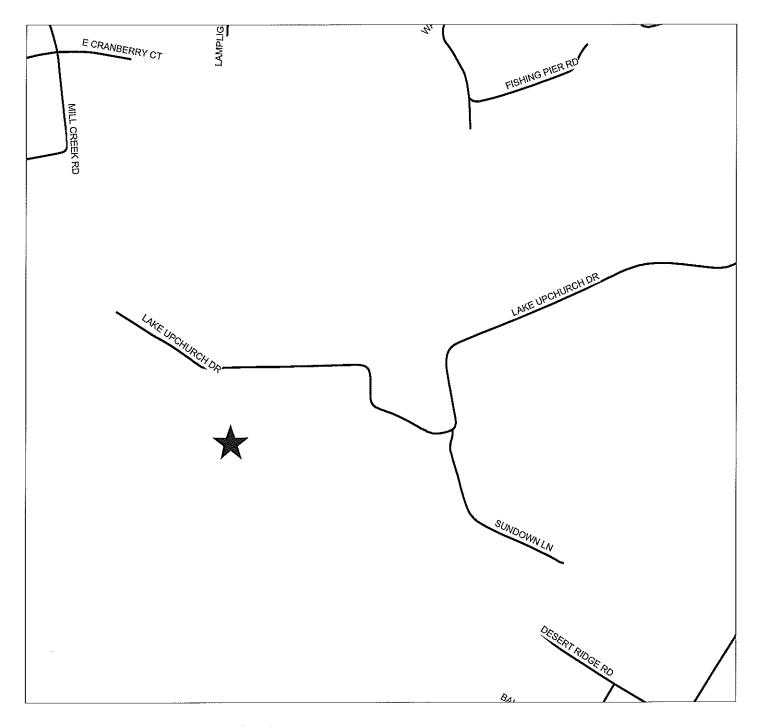
GRAYS CREEK VOLUNTEER FIRE DEPARTMENT CHURCH SUBDIVISION REVIEW CASE NO. 17-095



PIN(S): 0430-66-7059-Created by GJB - EMB JULY 31, 2017

^ℕ

RANDY VENTERS PROPERTY SUBDIVISION REVIEW CASE NO. 17-098



PIN(S): 9493-27-0402- & 9493-27-4431-Created by GJB - EMB AUGUST 7, 2017

^ℕ

MITCHELL & TONYA ACKERMAN PROPERTY SUBDIVISION REVIEW CASE NO. 17-097

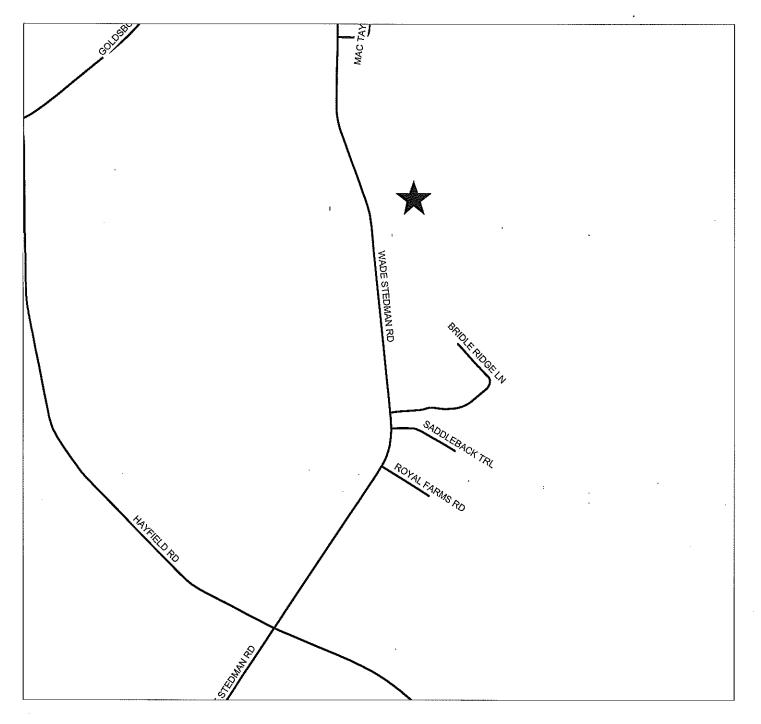


PIN(S): 1431-80-7242-Created by GJB - EMB AUGUST 3, 2017

Map not to scale

∾ ↑

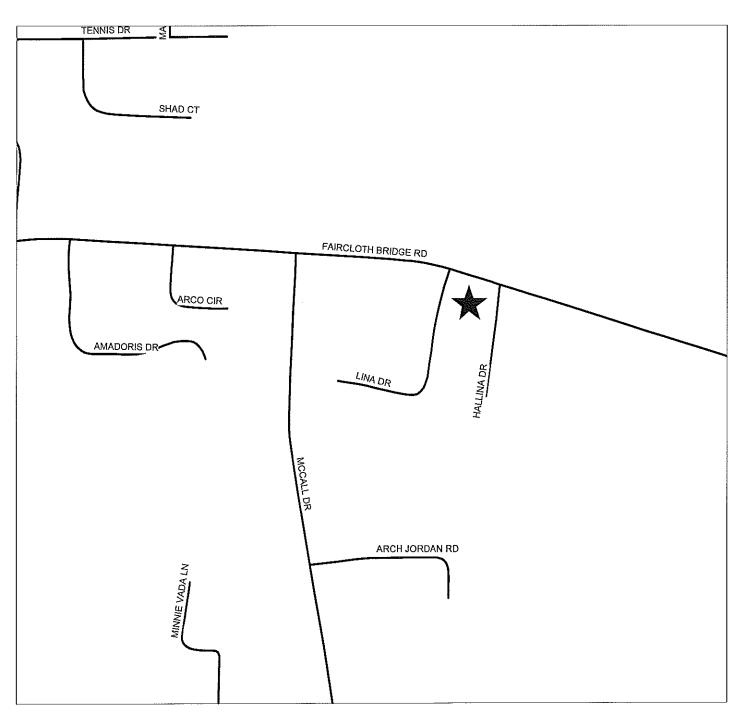
SANDY GROVE BAPTIST CHURCH SITE PLAN REVIEW CASE NO. 17-101



PIN(S): 0499-07-8732- & 0499-07-9767-Created by GJB - EMB AUGUST 9, 2017

∾ 1

MEGAN BALL PROPERTY GROUP DEVELOPMENT REVIEW CASE NO. 17-100

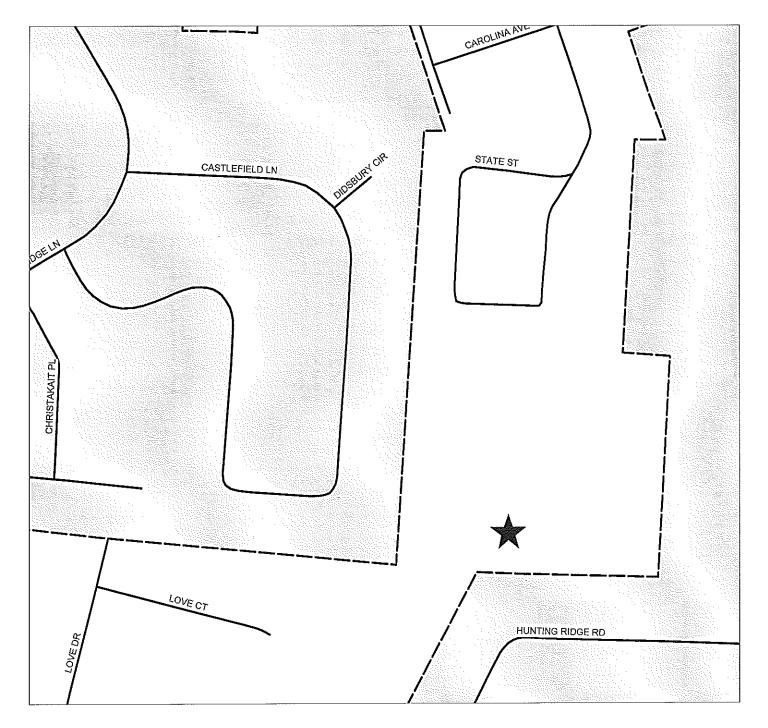


PIN(S): 0497-55-5770-Created by GJB - EMB AUGUST 8, 2017

Map not to scale

∾ 1ो

DUKE ENERGY PROGRESS SUBSTATION EXPANSION R10 SITE PLAN REVIEW CASE NO. 17-099

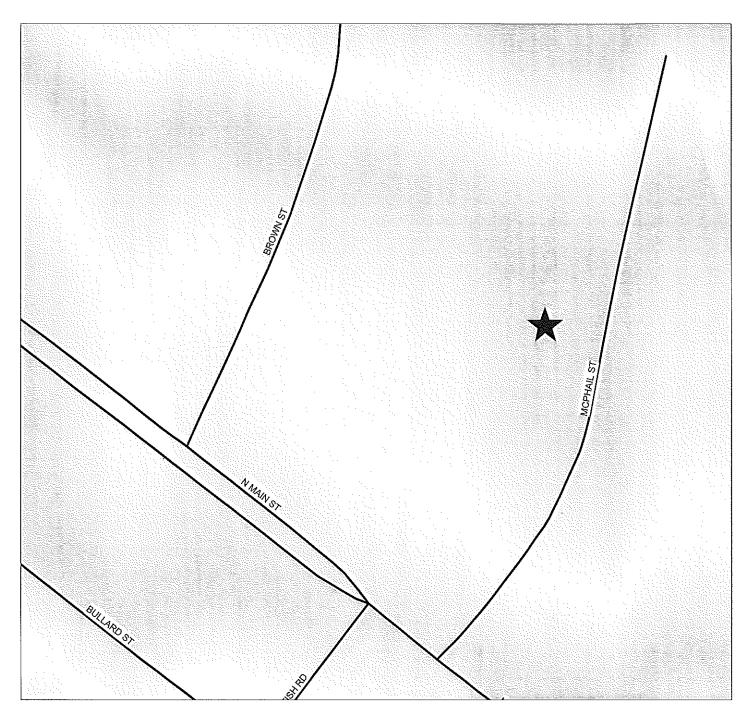


PIN(S): 0404-97-4023-Created by GJB - EMB AUGUST 16, 2017

Map not to scale

^N

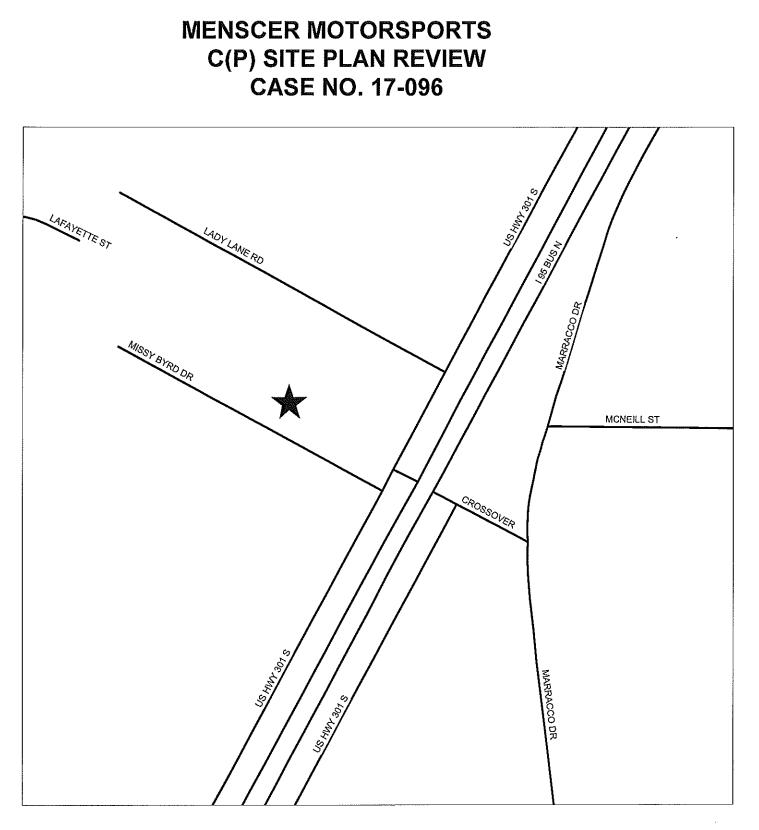
HARVEST BAPTIST CHURCH R6 SITE PLAN REVIEW CASE NO. 17-094



PIN(S): 0414-57-0030-Created by GJB - EMB JULY 31, 2017

Map not to scale

∾ ↑



•

PIN(S): 0423-17-5229-Created by GJB - EMB AUGUST 2, 2017

∾ 1

DAVIS PROPERTY ZERO LOT LINE SUBDIVISION REVIEW CASE NO. 17-104



PIN(S): 0452-11-3615-Created by GJB - EMB AUGUST 24, 2017

Map not to scale

∾ ↑