
Charles C. Morris, Vice-Chair Town of Linden David Averette, Dr. Marion Gillis-Olion Roy Turner, Cumberland County



Nancy Roy, AICP Director Thomas J. Lloyd, Deputy Director

Joe W. Mullinax, Town of Spring Lake Donovan McLaurin, Wade, Falcon & Godwin Harvey Cain, Jr. Town of Stedman


Planning and Inspections Department

TENTATIVE AGENDA MAY 17, 2005

- I. INVOCATION AND PLEDGE OF ALLEGIANCE
- II. APPROVAL OF/ADJUSTMENTS TO AGENDA
- III. PUBLIC HEARING DEFERRALS
- IV. ABSTENTIONS BY BOARD MEMBERS
- V. POLICY STATEMENT REGARDING PUBLIC HEARING TIME LIMITS
- VI. CONSENT ITEMS
 - A. APPROVAL OF THE MINUTES OF MAY 3, 2005
 - B. P05-26: REZONING OF AN 8.04-ACRE PORTION OF A 46.82-ACRE TRACT FROM A1 TO R10 OR A MORE RESTRICTIVE ZONING DISTRICT, ON THE SOUTH SIDE OF BRAXTON ROAD, WEST OF CHICKEN FOOT ROAD, OWNED BY BRAXTON DEVELOPERS, LLC.
 - C. P05-27: REZONING OF TWO PARCELS TOTALING 15.0 ACRES FROM RR TO R10, OR A MORE RESTRICTIVE ZONING DISTRICT, SOUTHWEST OF FISHER ROAD, WEST OF LAKEWOOD DRIVE, SUBMITTED BY JULIAN T. MANN, JR., OWNED BY JEANNE A.S. RILEY.
 - D. P05-30: REZONING OF 2.12 ACRES FROM R10 TO R6A OR A MORE RESTRICTIVE ZONING DISTRICT AT 2270 CARBINE STREET, SUBMITTED BY NEIL YARBOROUGH, OWNED BY DANCAROL REAL ESTATE LP.
 - E. P05-31: REZONING OF 2.0 ACRES FROM A1 TO R40A OR A MORE RESTRICTIVE ZONING DISTRICT AT 6641 FAIRCLOTH BRIDGE ROAD, OWNED BY RUBIN W. MCLAURIN.
 - F. P05-33: REZONING OF 87.40 ACRES FROM RR TO R10 OR A MORE RESTRICTIVE ZONING DISTRICT AT 204 TOM STARLING ROAD, SUBMITTED BY PASCHAL STEWART, OWNED BY W.P. STEWART HEIRS.

- G. P05-34: REZONING OF 10.55 ACRES FROM RR TO R10, OR A MORE RESTRICTIVE ZONING DISTRICT, WEST OF GRIMES ROAD, NORTH OF STONEY POINT ROAD, OWNED BY WARD P. BELLOMY.
- VII. PUBLIC HEARING ITEMS
 - A. P05-29: REZONING OF 1.52 ACRES FROM R10 TO R6A OR A MORE RESTRICTIVE ZONING DISTRICT AT 2309 DIXIE TRAIL, SUBMITTED BY NEIL YARBOROUGH, OWNED BY DANCAROL REAL ESTATE LP.
 - B. P05-32: REZONING OF 76.0 +/- ACRES FROM A1 TO R40 ON THE EAST AND WEST SIDES OF THROWER ROAD, SOUTH OF JOHN MCMILLAN ROAD, SUBMITTED BY JAMES C. HASTY, OWNED BY R.L. CASHWELL, JR. AND REBECCA C. JOHNSON.
- VIII. DISCUSSION
- IX. FOR YOUR INFORMATION
 - A. DIRECTOR'S UPDATE
- X. ADJOURNMENT

Charles C. Morris, Vice-Chair Town of Linden David Averette, Dr. Marion Gillis-Olion Roy Turner, Cumberland County



Nancy Roy, AICP Director Thomas J. Lloyd, Deputy Director

Joe W. Mullinax, Town of Spring Lake Donovan McLaurin, Wade, Falcon & Godwin Harvey Cain, Jr. Town of Stedman

Planning and Inspections Department

M I N U T E S May 3, 2005

Members Present

Members Absent

Mr. Clifton McNeill, Chair Mr. Charles Morris, Vice-Chair Mr. Harvey Cain, Jr. Mr. Donovan McLaurin Mr. Roy Turner Mr. David Averette Dr. Marion Gillis-Olion Mr. Joe W. Mullinax

Others Present

Ms. Nancy Roy, Director Mr. Tom Lloyd, Dep. Director Ms. Donna McFayden Ms. Barbara Swilley Mr. Grainger Barrett, Co. Atty.

I. INVOCATION AND PLEDGE OF ALLEGIANCE

Mr. McLaurin delivered the invocation, and Chair McNeill led those present in the Pledge of Allegiance.

II. APPROVAL OF/ADJUSTMENTS TO AGENDA

Mr. Lloyd reported that Case P05-09 could be moved to the Consent Items. Chair McNeill noted a letter that they received that would be discussed. A motion was made by Vice-Chair Morris and seconded by Mr. Turner to approve the Agenda as amended. The motion passed unanimously.

- III. CONSENT ITEMS
 - A. APPROVAL OF THE MINUTES OF APRIL 19, 2005

Chair McNeill asked that the vote on Case P05-23 was incorrect and should be changed. Mr. McLaurin said on Case P04-76, the applicant made the statement that he had owned the property for 40 years. He said that the property was actually purchased by the applicant in 1998. He asked that the Minutes be changed. Mr. Barrett said that because it was said, the Minutes could not be changed; however, the correction would be reflected in these Minutes. A motion was made by Mr. Turner and seconded by Mr. Cain to approve the Minutes of April 19, 2005 with the correction to Case P05-23. The motion passed unanimously.

A. P05-09: REZONING OF 63.81+/- ACRES FROM CD AND R10 TO R10, R5A AND C3 OR A MORE RESTRICTIVE ZONING DISTRICT, WEST OF LILLINGTON HIGHWAY, NORTH OF CHAPEL HILL ROAD, SUBMITTED BY JAMES M. KIZER, OWNED BY ALBERT ALABASTER, SR., DONALD B. OUTLAW AND HARVEY E. OUTLAW.

The Planning staff recommended approval of the R10 and R5A Districts and denial of the C3 District and approval of the C(P) District based on the following:

- 1. Site plan review is desirable at this location; and
- 2. The uses allowed in the R10 and R5A Districts are compatible with the land uses in the area.

No one appeared in favor of or in opposition to the request.

A motion was made by Mr. McLaurin and seconded by Vice-Chair Morris to follow the staff recommendation and approve the R10 and R5A Districts, deny the C3 District and approve the C(P) District. The motion passed unanimously.

B. 05-063: HUBERT MITCHELL BRAMBLE SUBDIVISION REVIEW ON THE WEST SIDE OF CHICKEN FOOT ROAD, SOUTH OF CANADY POND ROAD FOR A VARIANCE FROM SECTION 3.17.C, CUMBERLAND COUNTY SUBDIVISION ORDINANCE.

A motion was made by Mr. McLaurin and seconded by Vice-Chair Morris to follow the staff recommendation and grant the variance. The motion passed unanimously.

- IV. DISCUSSION
 - A. COUNTY ZONING ORDINANCE

Mr. Lloyd said that the Board members received the final draft of the Zoning Ordinance, and the R87 District was left in, but displayed in a strikeover format in case the members chose to keep it in the Ordinance.

A discussion occurred regarding farmers continuing to farm the 40 percent of a tract that is designated for open space. Mr. Barrett said, speaking as a resident of the County, not as the Board's attorney, that the provision should accomplish two goals: 1) to preserve the rural character and habitat; and 2) to preserve amenities for residents. He said that there should be a balance between the two. He said that the 40 percent open space doesn't serve as an amenity to citizens if it is exclusively in private hands. He suggested that the Board set the number of 10-year periods that be allowed to assure that the land didn't remain farmed forever. He suggested that 20 years would be fair, and no more than 30 should be allowed because the residents then rely on the County to provide their recreational space. Vice-Chair Morris asked if it was assumed that the land would end up as the responsibility of the County. Mr. Barrett said that it was not, however, once the land is no longer farmed, it reverts to open space for the property owners to use, and the balance shifts to an amenity to the property owners. Chair McNeill said if the farmers are locked into a 10-year time frame, and the homeowners' association doesn't want the land after that time, then it could become a dumping ground. Mr. Barrett said that the cases would go before the Legal Department when the density developments are formed, and the Department would require that the land automatically be sent to the homeowners' association. Vice-Chair Morris said historically, he'd never seen land of any magnitude (over 10 acres) become neglected. Mr. Barrett said that typically these cases will involve farmers selling the land for development, and the developer would allow the farmer use of the open space to continue his career for a few years. He said that the land could then remain a natural area for walking, fishing, etc. He said that the level of involvement for homeowners' associations could vary. He said that anything dealing with common area would go before the County Attorney's office.

Mr. Barrett said in terms of grammar and language corrections, they could be made at the time of the one-year review.

Ms. Roy pointed out the Resolution that was included with the Ordinances setting up an annual review of the Ordinance on the anniversary date of adoption.

Mr. Lloyd said that all of the Board's requested changes were made, and the R87 was hatched in case the Board members wanted to add it back in. He said that the Ordinance will be correct when sent to the Commissioners.

Mr. Lloyd said that the Board had asked for a 40-foot buffer along the front of a tract, and the Ordinance reads a 40-foot buffer is required around the entire tract. He said that this has been corrected, and a 20-foot buffer will be required around the remainder of the tract.

Vice-Chair Morris said that he would like to keep the R87 District because it is perfect for land that is adjacent to Fort Bragg, allowing the density that Fort Bragg prefers and allowing the property owner good use of the property. He said that the A1 District is the alternative, and it allows all kinds of uses. Chair McNeill said that he didn't see that the R87 would help the landowner. Mr. McLaurin said that the landowners could instead do a large-lot density subdivision. Vice-Chair Morris said that larger lot subdivisions with restrictive covenants are used around his home, but the Planning Board is unaware that the land is restricted when making decisions on surrounding property. Vice-Chair Morris again stated that the R87 District would meet Fort Bragg's needs and increase property values. Mr. McLaurin said the land could be zoned R40 to allow only residential and then subdivided into larger lots.

Mr. Lloyd said land value wise, the R87 would probably make the land more valuable. Chair McNeill said that it wasn't the Board's responsibility to increase property values. Ms. Roy said that the health, safety and welfare are Ordinance goals, and welfare has been interpreted as protection of property values.

Mr. McLaurin said a large-lot density subdivision would satisfy Fort Bragg. Vice-Chair Morris said that the R87 District could be a tool to meet value needs and the requests of Fort Bragg. He said if it remains in the Ordinance and is not used, it can be eliminated.

When Chair McNeill asked who wanted to keep the R87 District in the Ordinance, Vice-Chair Morris was the only one who responded.

Chair McNeill asked if in Section 309D, PND would become the R10 District. Mr. Lloyd said that it would because of the mixed-use district alternative and the fact that the density of the PND is that of the R10 District. Vice-Chair Morris said that the PND allows five percent commercial use. Ms. Roy said that it had not been used. Chair McNeill said that he understood that the PND would be treated as a dormant district. Vice-Chair Morris agreed and said that zoning shouldn't be changed. Chair McNeill said that changing the HS(P) and C3 to C(P) was agreed to by the Board, but he didn't remember agreeing to change the PND to R10. Vice-Chair Morris said that there is a lot of PND property in Linden that would become R10. Chair McNeill pointed out if a property owner intended to ultimately develop the five percent commercial, he wouldn't be able to do so if the zoning

is changed to R10. He said that the Board would prefer to treat the PND as a dormant district, rather than change it to R10. Ms. Roy questioned keeping the PND in the Ordinance, and Vice-Chair Morris said that there would be no new applications, so it wouldn't require monitoring. All members agreed that the PND should be treated as a dormant district.

Chair McNeill then asked in what districts density developments would be allowed. Mr. Lloyd said that they would be allowed in all residential districts, treated as a Conditional Use District, so they would become R5CUD or R6CUD. Ms. Roy said it wouldn't be feasible to use the density developments in some districts because the lots would be too small. Mr. Lloyd said that they probably would not be used in districts requiring lot sizes smaller than the R10 District. Chair McNeill said he thought the proposal was originally created for use in the A1, R40 and R20 Districts. Mr. Lloyd said that it was, but staff decided it could be used in other districts as well once the double density requirement was changed to. Chair McNeill asked if the Board would have the discretion of how much the density was increased. Mr. Lloyd said that it would, and would also approve the plans.

Vice-Chair Morris asked about high-rise apartments being allowed in the density developments. Mr. Lloyd said that they would because multi-family uses are allowed in all residential districts except the RR. He added that plan approval would still be required.

Chair McNeill expressed concern about the Board approving a request for A1 to R30 and then a year later, the same person asking for a density development—creating an R15 density. Ms. Roy said that the Board wouldn't have to approve the second request. Chair McNeill asked if the properties would be monitored so that the Board would be made aware that it was a second request. Ms. Roy said that the staff keeps case histories on all cases. Mr. Lloyd said that the documentation is available now showing previous zoning on the cases. He said that staff could make it a policy to include the history during the public hearings.

Mr. Turner questioned whether the Board decided to restrict the 40 percent open space to a certain percentage of unusable land. Ms. Roy said that at the last meeting, they decided not to assign a percentage. Chair McNeill said that the members felt it was going too far to require a certain percentage to be useable. He added that with buffering as part of the 40 percent, it would mean that some of the land would have to be usable. Chair McNeill said that the issue should be looked at when the one-year review is made. Mr. Turner said that he thought a percentage of usable land in the 40 percent should be included. Vice-Chair Morris said that the buffer would cover it, but staff should be directed to keep a close watch on it.

Mr. McLaurin said that Zero Lot Line developments in R20 Districts were equally as important. Mr. Lloyd said that Zero Lot Line developments are included in a different Ordinance.

Chair McNeill said that it looked like everything was pretty much corrected except for the PND. He noted that the buffering requirement had already been corrected by staff. He then brought up the wording that Mr. Barrett suggested regarding the 10-year periods. Ms. Roy asked to how many 10-year periods the members wished to limit the extensions.

The members didn't think that the farmers would want to have a limit set. Vice-Chair Morris said that the homeowners' associations should have the right to determine how long the open space could be farmed. Ms. Roy explained that Mr. Barretts' concern is residents expecting the County to provide recreation. Chair McNeill said that he wasn't sure that should be a Board determination. Ms. Roy asked if the members would prefer that the time not be limited. The Board discussed it and unanimously agreed to insert a period after "agricultural uses" in the Ordinance and not limit the time that a farmer can farm the open space.

Mr. McLaurin said that the fence height around swimming pools should be 48 inches, not 42 inches as agreed upon in an early Committee meeting. Mr. Lloyd looked it up in the proposed Ordinance and found that it had already been changed to four feet. The members agreed that it should be four feet.

A motion was made by Vice-Chair Morris and seconded by Mr. McLaurin to accept the Ordinance as amended and recommend the annual review process and forward the Ordinance and Resolution to the Commissioners. The motion passed unanimously.

Chair McNeill thanked the staff for their hard work on the monumental task and directed Ms. Roy to relay his thanks to the staff involved.

V. FOR YOUR INFORMATION

A. DIRECTOR'S UPDATE

Ms. Roy said that the Commissioners don't meet in July. She asked if the Planning Board wanted to cancel their July 5th meeting. A motion was made by Vice-Chair Morris and seconded by Mr. Turner to cancel the July 5, 2005 meeting. The motion passed unanimously.

Ms. Roy suggested that Glenn Prillaman from Fort Bragg give a presentation to the Board on the greenbelt around Fort Bragg that is treated as a pathway for birds. Chair McNeill said that Fort Bragg is under the gun to meet criteria for the red cockaded woodpecker. Ms. Roy agreed and said if they don't, Fish and Wildlife could disallow building on certain property on Fort Bragg.


Ms. Roy said that at the first meeting in June, Ms. Chapman is to give a TIP presentation. She suggested that Mr. Prillaman also give a presentation on that date. The Board members agreed and asked Ms. Roy to contact Mr. Prillaman and also invite the Spring Lake Board.

VI. ADJOURNMENT

There being no further business, the meeting adjourned at 8:25 p.m.

Charles C. Morris, Vice-Chair Town of Linden David Averette, Dr. Marion Gillis-Olion Roy Turner, Cumberland County

May 12, 2005



Nancy Roy, AICP Director Thomas J. Lloyd, Deputy Director

Joe W. Mullinax, Town of Spring Lake Donovan McLaurin, Wade, Falcon & Godwin Harvey Cain, Jr. Town of Stedman

Planning and Inspections Department

MEMO TO: PLANNING BOARD

FROM: PLANNING STAFF

SUBJECT: STAFF RECOMMENDATIONS FOR MAY 17, 2005 MEETING

P05-26: REZONING OF AN 8.04-ACRE PORTION OF A 46.82-ACRE TRACT FROM A1 TO R10 OR A MORE RESTRICTIVE ZONING DISTRICT, ON THE SOUTH SIDE OF BRAXTON ROAD, WEST OF CHICKEN FOOT ROAD, OWNED BY BRAXTON DEVELOPERS, LLC.

The Planning staff recommends approval of the R10 Residential District based on the following:

- 1. The 2010 Land Use Plan recommends low-density residential development at this location; and
- 2. The uses allowed in the R10 District are consistent with those in the surrounding neighborhood.

The Planning staff finds that the subject property is also suitable for the R40, R30, R20 and R15 Residential Districts.

SITE PROFILE <u>P05-26</u>

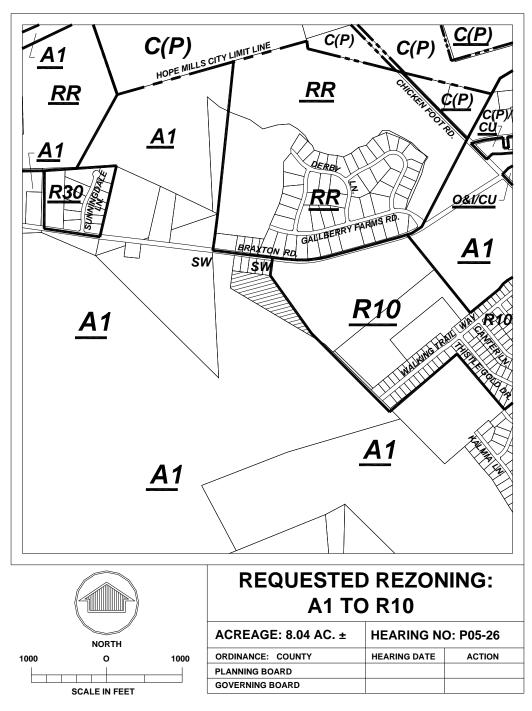
REZONING OF AN 8.04 ACRE PORTION OF A 46.82 ACRE TRACT FROM A1 TO R10 OR TO A MORE RESTRICTIVE ZONING DISTRICT, ON THE SOUTH SIDE OF BRAXTON ROAD, WEST OF CHICKEN FOOT ROAD, OWNED BY BRAXTON DEVELOPERS, LLC.

Site Information: Applicant/Owner: BRAXTON DEVELOPERS, LLC. Area: 46.82 acres Frontage & Location: 1,800 feet on Braxton Road **Depth:** 1,500 feet Jurisdiction: County Adjacent Property: No Current Use: Vacant **Initial Zoning:** June 25, 1980 (Area 13) **Zoning Violation(s):** None Surrounding Zoning: North-A1, RR, Hope Mills city limt, East- A1, R10, South-A1, and West-A1, R30 Surrounding Land Use: Single family residential 2010 Land Use Plan: Low Density Residential Designated 100-Year Floodplain or Floodway: No Flood Watershed Area: No **Urban Services Area:** Yes Water/Sewer Availability: PWC / PWC School Capacity/Enrolled: Gallberry Farms Elementary 901/958, Gray's Creek Middle 450/524, Gray's Creek High 1000, 961 Military Impact Area: No Highway Plan: No road improvements or new constructions specified for this area. Average Daily Traffic Count (2000): 450 on Braxton Road

Notes:


Density minus 20% for roads:

A1 - 3 lots
R40 – 7 lots
$R20-14 \ lots$
R10 – 28 lots



PORT. OF PIN: 0422-37-8483

Charles C. Morris, Vice-Chair Town of Linden David Averette, Dr. Marion Gillis-Olion Roy Turner, Cumberland County



Nancy Roy, AICP Director Thomas J. Lloyd, Deputy Director

Joe W. Mullinax, Town of Spring Lake Donovan McLaurin, Wade, Falcon & Godwin Harvey Cain, Jr. Town of Stedman

Planning and Inspections Department

May 12, 2005

MEMO TO: PLANNING BOARD

FROM: PLANNING STAFF

SUBJECT: STAFF RECOMMENDATIONS FOR MAY 17, 2005 MEETING

P05-27: REZONING OF TWO PARCELS TOTALING 15.0 ACRES FROM RR TO R10, OR A MORE RESTRICTIVE ZONING DISTRICT, SOUTHWEST OF FISHER ROAD, WEST OF LAKEWOOD DRIVE, SUBMITTED BY JULIAN T. MANN, JR., OWNED BY JEANNE A.S. RILEY.

The Planning staff recommends approval of the R10 Residential District based on the following:

- 1. The 2010 Land Use Plan recommends low-density residential development at this location; and
- 2. The uses allowed in the R10 District are consistent with those in the surrounding neighborhood.

The Planning staff finds that the subject property is also suitable for the R15 Residential District.

SITE PROFILE <u>P05-27</u>

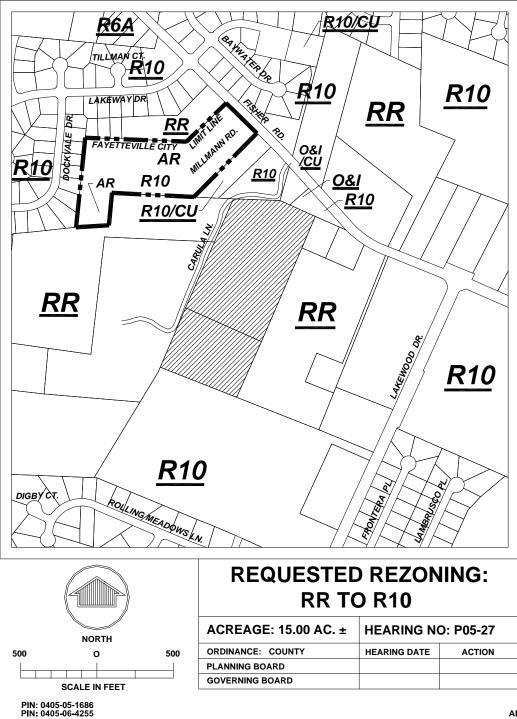
REZONING OF TWO PARCELS TOTALING 15.0 ACRES FROM RR TO R10 OR TO A MORE RESTRICTIVE ZONING DISTRICT, LOCATD SOUTHWEST OF FISHER ROAD, WEST OF LAKEWOOD DRIVE, SUBMITTED BY JULIAN T. MANN, JR., OWNED BY JEANNE A. S. RILEY.

Site Information: Applicant/Owner: JULIAN T. MANN, JR. / JEANNE A. S. RILEY Area: 15.0 acres **Depth:** 1,300 feet Jurisdiction: County Adjacent Property: No Current Use: Vacant Initial Zoning: February 6, 1976 (Area 5) **Zoning Violation(s):** None Surrounding Zoning: North-RR, R10, R10/CU, R6A, O&I, city limits, East and South-RR, R10 and West-RR, R10, city limits Surrounding Land Use: Child care/school, daycare, professional offices, horse ranch, landscaping company, refinery 2010 Land Use Plan: Low Density Residential Designated 100-Year Floodplain or Floodway: No Flood Watershed Area: No Within Area Considered for Annexation: Yes Urban Services Area: Yes Water/Sewer Availability: PWC water and sewer on Fisher Road School Capacity/Enrolled: Honeycutt Elementary 901/811, John Griffin Middle 1238/1219, Jack Britt High 1750/1723 Military Impact Area: Yes **Highway Plan:** No road improvements or new constructions specified for this area. Average Daily Traffic Count (2000): 7,000 on Fisher Road

Notes:


Density minus 20% for roads:

RR – 26 lots	
R15 – 34 lots	
R10 – 52 lots	



AF

Charles C. Morris, Vice-Chair Town of Linden David Averette, Dr. Marion Gillis-Olion Roy Turner, Cumberland County



Nancy Roy, AICP Director Thomas J. Lloyd, Deputy Director

Joe W. Mullinax, Town of Spring Lake Donovan McLaurin, Wade, Falcon & Godwin Harvey Cain, Jr. Town of Stedman

Planning and Inspections Department

May 12, 2005

MEMO TO: PLANNING BOARD

FROM: PLANNING STAFF

SUBJECT: STAFF RECOMMENDATIONS FOR MAY 17, 2005 MEETING

P05-30: REZONING OF 2.12 ACRES FROM R10 TO R6A OR A MORE RESTRICTIVE ZONING DISTRICT AT 2270 CARBINE STREET, SUBMITTED BY NEIL YARBOROUGH, OWNED BY DANCAROL REAL ESTATE LP.

The Planning staff recommends approval of the R6A Residential District based on the finding that the uses allowed in the R6A District are consistent with the character of the neighborhood.

The Planning staff finds that the subject property is also suitable for the R6 Residential District.

SITE PROFILE P05-30

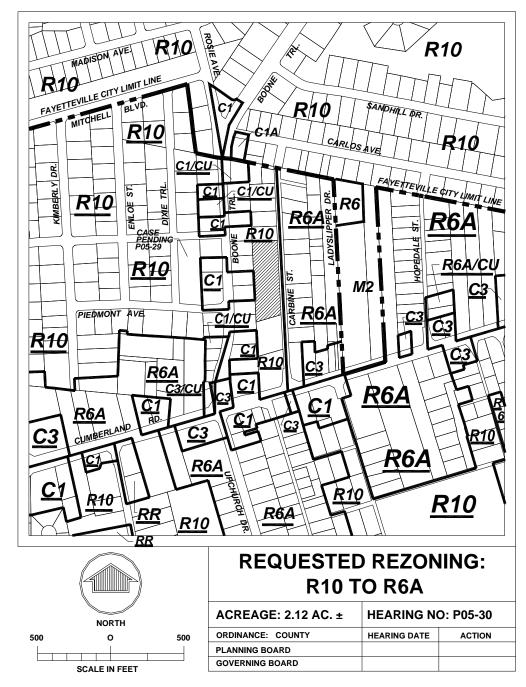
REZONING OF 2.12 ACRES FROM R10 TO R6A OR TO A MORE RESTRICTIVE ZONING DISTRICT, AT 2270 CARBINE STREET, SUBMITTED BY NEIL YARBOROUGH, OWNED BY DANCAROL REAL ESTATE LP.

Site Information:

Applicant/Owner: NEIL YARBOROUGH / DANCAROL REAL ESTATE LP Area: 2.12 acres Frontage & Location: 507 feet on Carbine Street **Depth:** 179 feet Jurisdiction: County Adjacent Property: No Current Use: Residential Initial Zoning: August 1, 1975 (Area 3) **Zoning Violation(s):** None Surrounding Zoning: North and East-R10, R6A, C1, C1/CU, city limits, South-RR, R10, R6A, C1, C3, and West-R10, R6A, C1, C3 Surrounding Land Use: Car wash, vacant commercial, vinyl shop, nail and hair salon, building company, pet shop, thrift mart, heating/air conditioning shop, duplex, barber shop, nursery, four mobile home parks, vacant commercial, power station, two no name commercial businesses, daycare, automotive and open storage 2010 Land Use Plan: Low Density Residential Designated 100-Year Floodplain or Floodway: No Flood Watershed Area: No Municipal Influence Area: None Within Area Considered for Annexation: No Street Designation: None Proposed Interchange or Activity Node: No Urban Services Area: Yes Water/Sewer Availability: PWC water available on Carbine Street / PWC Sewer available on Boone Trail School Capacity/Enrolled: Cumberland Road Elementary 377/ 393, Ireland Drive Middle 378/386, Douglas Byrd Middle 711/770, Douglas Byrd High 1320/1318 Subdivisions: Subdivision Review 92-30 Military Impact Area: No Highway Plan: No road improvements or new constructions specified for this area.

Notes:

Density:	R10 – 12 units
	R6A – 22 units
	(MHP - 17 units)



PIN: 0416-91-6091

AF

Charles C. Morris, Vice-Chair Town of Linden David Averette, Dr. Marion Gillis-Olion Roy Turner, Cumberland County



Nancy Roy, AICP Director Thomas J. Lloyd, Deputy Director

Joe W. Mullinax, Town of Spring Lake Donovan McLaurin, Wade, Falcon & Godwin Harvey Cain, Jr. Town of Stedman

Planning and Inspections Department

May 12, 2005

MEMO TO:

FROM: PLANNING STAFF

SUBJECT: STAFF RECOMMENDATIONS FOR MAY 17, 2005 MEETING

PLANNING BOARD

P05-31: REZONING OF 2.0 ACRES FROM A1 TO R40A OR A MORE RESTRICTIVE ZONING DISTRICT AT 6641 FAIRCLOTH BRIDGE ROAD, OWNED BY RUBIN W. MCLAURIN.

The Planning staff recommends approval of the R40A District based on the finding that the uses allowed in the R40A District are consistent with the character of the neighborhood.

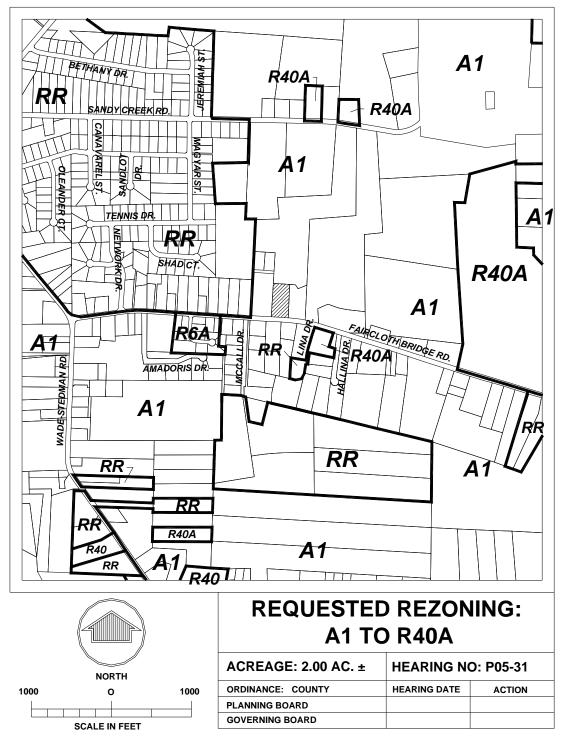
SITE PROFILE P05-31

REZONING OF 2.0 ACRES FROM A1 TO R40A OR TO A MORE RESTRICTIVE ZONING DISTICT, AT 6641 FAIRCLOTH BRIDGE ROAD, OWNED BY RUBIN W. MCLAURIN.

Site Information: Applicant/Owner: RUBIN W. MCLAURIN Area: 2.0 acres Frontage & Location: 213 feet on Faircloth Bridge Road **Depth:** 417 feet Jurisdiction: County Adjacent Property: No Current Use: Residential Initial Zoning: September 3, 1996 (Area 20) **Zoning Violation(s):** None Surrounding Zoning: North-A1, R40A, RR, and South-A1, R40, R40A, RR, R6A Surrounding Land Use: Single family residential 2010 Land Use Plan: Farmland Designated 100-Year Floodplain or Floodway: No Flood Watershed Area: No Urban Services Area: No Water/Sewer Availability: Well / Septic School Capacity/Enrolled: Stedman Primary 250/136, Stedman Elementary 390/260, Mac Williams Middle 1218/1154, Cape Fear High 1415/1517 Military Impact Area: No Highway Plan: No road improvements or new constructions specified for this area.

Notes:

Density: A1 - 1 unit R40A - 2 units




PIN:0497-56-0264

Charles C. Morris, Vice-Chair Town of Linden David Averette, Dr. Marion Gillis-Olion Roy Turner, Cumberland County

May 12, 2005

MEMO TO:



Nancy Roy, AICP Director Thomas J. Lloyd, Deputy Director

Joe W. Mullinax, Town of Spring Lake Donovan McLaurin, Wade, Falcon & Godwin Harvey Cain, Jr. Town of Stedman

Planning and Inspections Department

FROM: PLANNING STAFF

SUBJECT: STAFF RECOMMENDATIONS FOR MAY 17, 2005 MEETING

PLANNING BOARD

P05-33: REZONING OF 87.40 ACRES FROM RR TO R10 OR A MORE RESTRICTIVE ZONING DISTRICT AT 204 TOM STARLING ROAD, SUBMITTED BY PASCHAL STEWART, OWNED BY W.P. STEWART HEIRS.

The Planning staff recommends approval of the R10 Residential District based on the following:

- 1. The 2010 Land Use Plan calls for medium-density residential use at this location, which would allow for higher density; and
- 2. Public utilities are available to serve the site. .

The Planning staff finds that the subject property is also suitable for the R20 and R15 Residential Districts.

SITE PROFILE <u>P05-33</u>

REZONING OF 87.40 ACRES FROM RR TO R10 OR TO A MORE RESTRICTIVE ZONING DISTRICT, AT 204 TOM STARLING ROAD, SUBMITTED BY PASCHAL STEWART, OWNED BY W. P. STEWART HEIRS.

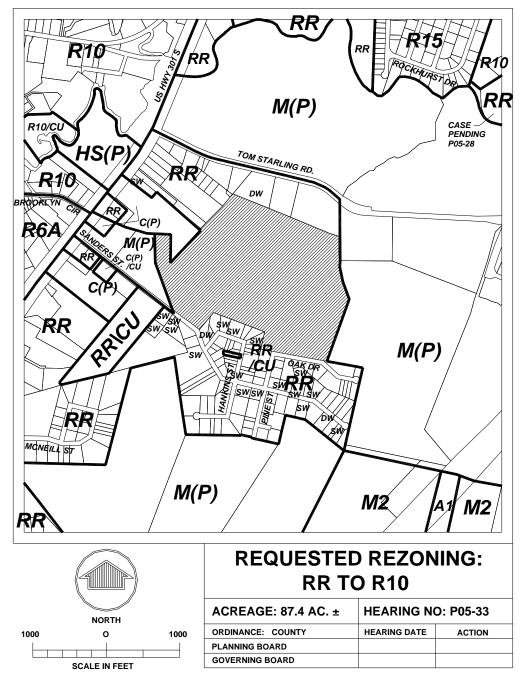
Site Information:

Applicant/Owner: PASCHAL STEWART / W. P. STEWART HEIRS **Area:** 87.40 acres Frontage & Location: 502 feet on Sanders Street **Depth:** 1,900 feet Jurisdiction: County Adjacent Property: No Current Use: Residential Initial Zoning: June 25, 1980 (Area 13) **Zoning Violation(s):** No Violations Surrounding Zoning: North-RR, R15, R10, M(P), East-A1, RR, M(P), M2, South-RR, RR/CU, M(P), M2, and West-RR, RR/CU, R10, R10/CU, R6A Surrounding Land Use: Two businesses, distribution business, trailer sales, waste industries, cabinet shop, equipment company, component warehouse, open storage of cars and trailers, communication business 2010 Land Use Plan: Medium Density Residential Designated 100-Year Floodplain or Floodway: No Flood Watershed Area: No Urban Services Area: Yes Water/Sewer Availability: PWC / PWC School Capacity/Enrolled: Galberry Farm Elementary 901/958, South View Middle 743/946, Gray's Creek High 1100/961 Subdivisions: NAR 04-000 Military Impact Area: No **Highway Plan:** No road improvements or new constructions specified for this area.

Notes:

Density minus 20% for roads:


RR – 152 lots R15 – 203 lots R10 – 304 lots



PIN:0423-69-2329

SP

Charles C. Morris, Vice-Chair Town of Linden David Averette, Dr. Marion Gillis-Olion Roy Turner, Cumberland County



Nancy Roy, AICP Director Thomas J. Lloyd, Deputy Director

Joe W. Mullinax, Town of Spring Lake Donovan McLaurin, Wade, Falcon & Godwin Harvey Cain, Jr. Town of Stedman

Planning and Inspections Department

May 12, 2005

MEMO TO:

FROM: PLANNING STAFF

SUBJECT: STAFF RECOMMENDATIONS FOR MAY 17, 2005 MEETING

PLANNING BOARD

P05-34: REZONING OF 10.55 ACRES FROM RR TO R10 OR A MORE RESTRICTIVE ZONING DISTRICT, WEST OF GRIMES ROAD, NORTH OF STONEY POINT ROAD, OWNED BY WARD P. BELLOMY.

The Planning staff recommends approval of the R10 Residential District based on the finding that the 2010 Land Use Plan calls for low-density residential development at this location.

The Planning staff finds that the subject property would also be suitable for the R15 Residential District.

SITE PROFILE <u>P05-34</u>

REZONING OF 10.55 ACRES FROM RR TO R10 OR TO A MORE RESTRICTIVE ZONING DISTRICT, LOCATED WEST OF GRIMES ROAD, NORTH OF STONEY POINT ROAD, OWNED BY WARD P. BELLOMY.

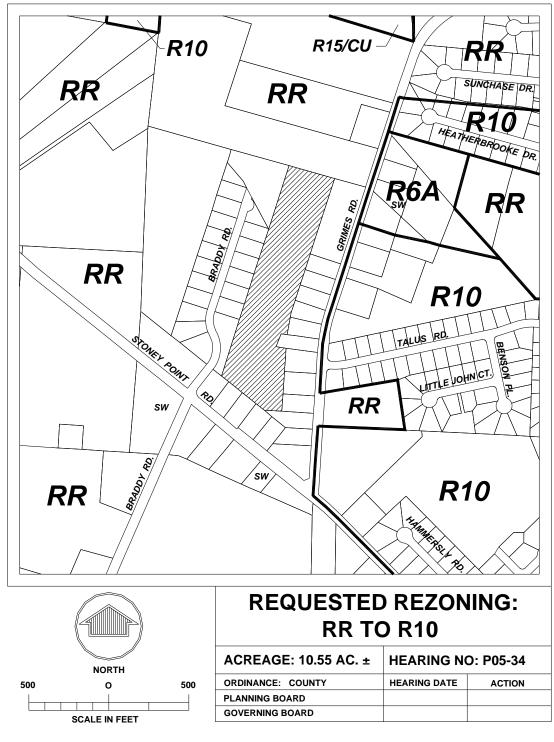
Site Information:

Applicant/Owner: WARD P. BELLOMY Area: 10.55 acres Frontage & Location: 60 feet on Scottish Lane **Depth:** 164 feet Jurisdiction: County **Adjacent Property:** Yes Current Use: Yes Initial Zoning: February 6, 1976 (Area 5) **Zoning Violation(s):** No Violations Surrounding Zoning: North-RR, R15/CU, R10, East-RR, R10, R6A, South-RR, R10, and West-RR Surrounding Land Use: Single family residential 2010 Land Use Plan: Low Density Residential Designated 100-Year Floodplain or Floodway: No Flood Watershed Area: No Within Area Considered for Annexation: Yes **Urban Services Area:** Yes Water/Sewer Availability: PWC / PWC School Capacity/Enrolled: Stoney Point Elementary 899/670, John Griffin Middle 1238/1219, Jack Britt High 1750/1723 Military Impact Area: Yes Highway Plan: The subject property falls within the 1000 foot corridor of the Favetteville Outer Loop. It may be impacted by this project. The Favetteville Outer Loop is identified as a Major Thoroughfare. This is a multi-lane facility with a current 350-foot right-of-way. Road improvements are included in the 2004-2010 MTIP. Planning: In progress, Design: In progress, ROW Acquisition: Post year, Construction: Post Year Average Daily Traffic Count (2000): 440 on Grimes Road

Notes:


Density minus 20% for roads:

RR – 18 lots	
R15 – 24 lots	
R10 – 36 lots	



PIN: 9485-93-4779

Charles C. Morris, Vice-Chair Town of Linden David Averette, Dr. Marion Gillis-Olion Roy Turner, Cumberland County



Nancy Roy, AICP Director Thomas J. Lloyd, Deputy Director

Joe W. Mullinax, Town of Spring Lake Donovan McLaurin, Wade, Falcon & Godwin Harvey Cain, Jr. Town of Stedman

Planning and Inspections Department

May 12, 2005

MEMO TO: PLANNING BOARD

FROM: PLANNING STAFF

SUBJECT: STAFF RECOMMENDATIONS FOR MAY 17, 2005 MEETING

P05-29: REZONING OF 1.52 ACRES FROM R10 TO R6A OR A MORE RESTRICTIVE ZONING DISTRICT AT 2309 DIXIE TRAIL, SUBMITTED BY NEIL YARBOROUGH, OWNED BY DANCAROL REAL ESTATE LP.

The Planning staff recommends denial of the R6A Residential District and approval of the R6 Residential District based on the finding that the uses allowed in the R6 Residential District are compatible with the surrounding neighborhood.

Note: Development review will require the property owner to connect to PWC sewer.

SITE PROFILE <u>P05-29</u>

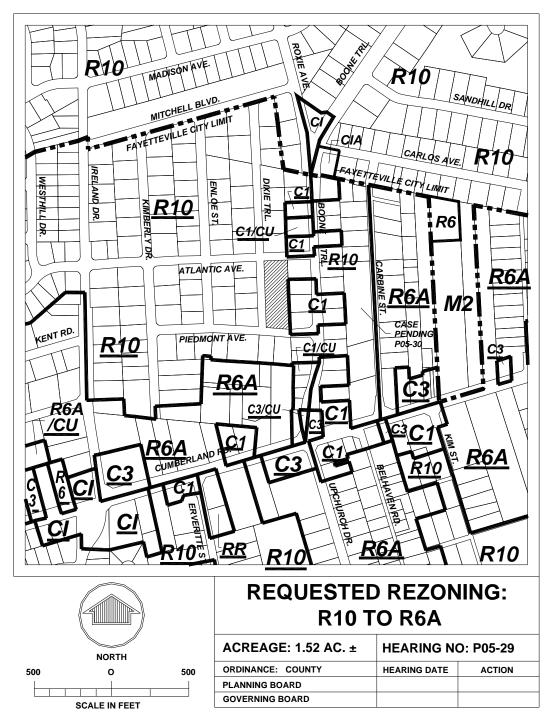
REZONING OF 1.52 ACRES FROM R10 TO R6A OR TO A MORE RESTRICTIVE ZONING DISTRICT, AT 2309 DIXIE TRAIL, SUBMITTED BY NEIL YARBOROUGH, OWNED BY DANCAROL REAL ESTATE LP.

Site Information:

Applicant/Owner: NEIL YARBOROUGH / CANCAROL REAL ESTATE LP Area: 1.52 acres Frontage & Location: 431 feet on Dixie Trail **Depth:** 151 feet Jurisdiction: County Adjacent Property: No Current Use: Residential Initial Zoning: August 1, 1975 (Area 3) **Zoning Violation(s):** None Surrounding Zoning: North- and East-R10, R6A, C1, C1/CU, city limits, South-RR, R10, R6A, C1, C3, and West-R10, R6A, C1, C3 Surrounding Land Use: Two duplex, car wash, vacant commercial, vinyl shop, nail and hair salon, building company, pet shop, thrift mart, heating/air conditioning shop, barber shop, nursery, mobile home park 2010 Land Use Plan: Low Density Residential Designated 100-Year Floodplain or Floodway: No Flood Watershed Area: No Urban Services Area: Yes Water/Sewer Availability: PWC / Septic tank (PWC sewer available on Boone Trail) School Capacity/Enrolled: Mary McArthur Elementary 486/506, Ireland Drive Middle 378/386, Douglas Byrd Middle 711/770, Douglas Bryd High 1320/1318 Subdivisions: Subdivision review 88-30 Military Impact Area: No **Highway Plan:** No road improvements or new constructions specified for this area. Average Daily Traffic Count (2000): 8,700 on Boone Trail

Notes:


Density:	R10 – 8 units
	R6A – 15 units
	(MHP – 12 units)



PIN:0416-91-1076

SP

Charles C. Morris, Vice-Chair Town of Linden David Averette, Dr. Marion Gillis-Olion Roy Turner, Cumberland County



Nancy Roy, AICP Director Thomas J. Lloyd, Deputy Director

Joe W. Mullinax, Town of Spring Lake Donovan McLaurin, Wade, Falcon & Godwin Harvey Cain, Jr. Town of Stedman

Planning and Inspections Department

May 12, 2005

MEMO TO: PLANNING BOARD

FROM: PLANNING STAFF

SUBJECT: STAFF RECOMMENDATIONS FOR MAY 17, 2005 MEETING

P05-32: REZONING OF 76.0 +/- ACRES FROM A1 TO R40 ON THE EAST AND WEST SIDES OF THROWER ROAD, SOUTH OF JOHN MCMILLAN ROAD, SUBMITTED BY JAMES C. HASTY, OWNED BY R.L. CASHWELL, JR. AND REBECCA C. JOHNSON.

The Planning staff recommends denial of the R40 Residential District based on the following:

- 1. The 2010 Land Use Plan calls for farmland at this location;
- 2. The area is zoned as it was when initially zoned with very few changes; and
- 3. This land is part of a Zero Lot Line Subdivision that has allowed the creation of less than two-acre lots.

SITE PROFILE <u>P05-32</u>

REZONING OF 76.0 +/- ACRES FROM A1 TO R40, LOCATED ON THE EAST AND WEST SIDES OF THROWER ROAD, SOUTH OF JOHN MCMILLAN ROAD, SUBMITTED BY JAMES C. HASTY, OWNED BY R. L. CASHWELL JR AND REBECCA C. JOHNSON.

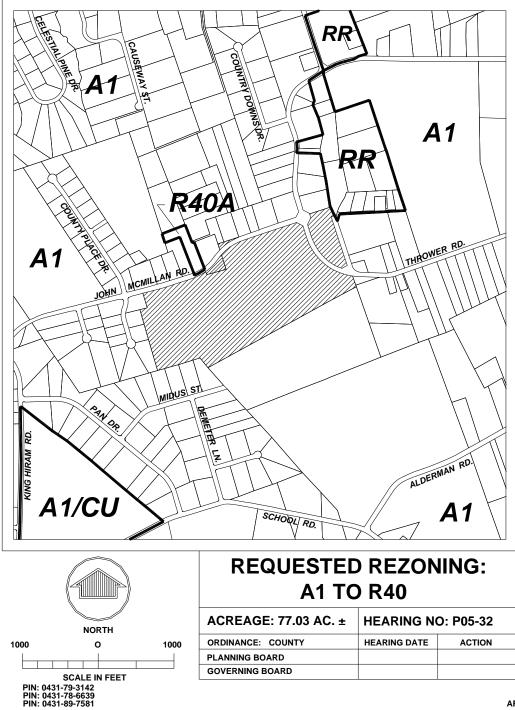
Site Information: Applicant/Owner: JAMES C. HASTY / R. L. CASHWELL JR AND REBECCA C. JOHNSON Area: 76.0 acres Frontage & Location: 2,400 feet on John McMillan Road **Depth:** 1.230 feet Jurisdiction: County Adjacent Property: No **Current Use:** Residential / Agricultural **Initial Zoning:** June 25, 1980 (Area 13) **Zoning Violation(s):** None Surrounding Zoning: North-A1, R40A, RR, and South-A1 and A1/CU Surrounding Land Use: Single family residential 2010 Land Use Plan: Farmland Designated 100-Year Floodplain or Floodway: No Flood Watershed Area: None Urban Services Area: No Water/Sewer Availability: Well / Septic Tank School Capacity/Enrolled: Gray's Creek Elementary 901/759, Gray's Creek Middle 450/524, Gray's Creek high 1100/961 Subdivisions: Subdivision Review 99-195, 99-211 Military Impact Area: No **Highway Plan:** No road improvements or new constructions specified for this area. Average Daily Traffic Count (2000): 420 on John McMillan Road

Notes:

Density minus 20% for roads:

A1 - 0 additional lots R40 - 54 additional lots

- Original subdivision was a 134.51 acre tract, zero lot line, allowed 64 lots.
- Currently, 41 lots platted/sold.



AF